

LLG meeting No 7 – Tuesday 17 July 2018



Introduction & Overview

- We'd like to update you on our work and overall design development
- We'll summarise the Phase Two consultation
- We'll look at the latest technical work
- We'll share what this means for development of the DCO
- We'll talk about what happens next and when
- We have a good amount of time for Q&A at the end



Programme headlines

- Phase Two consultation held 15 March to 23 April 2018
 - Six public exhibitions, more than 600 people
 - Phase Two feedback nearly 100 feedback responses
- Focused work happening with technical stakeholders
- Phase 2a Localised Consultation happening now
- Target to submit the DCO by the end of the summer





Iterative design process

- Further technical work and consultation has fed into further refinement of the proposals
- Direct engagement with statutory organisations
- Analysis of all issues and themes raised via feedback
- Design workshops
- Assessment and evaluation of potential design changes
- Strengthening of the proposals in line with Gazeley's design and operational experience, alongside market requirements



Issues and themes raised

- 1. Principle of the site and proposed use
- Need for SRFI in this location
- 3. Landscape and visual impacts
- 4. Rail connectivity and capacity
- 5. Traffic and the road network
- 6. Potential change to the character of the villages
- 7. Environmental air, noise, light etc

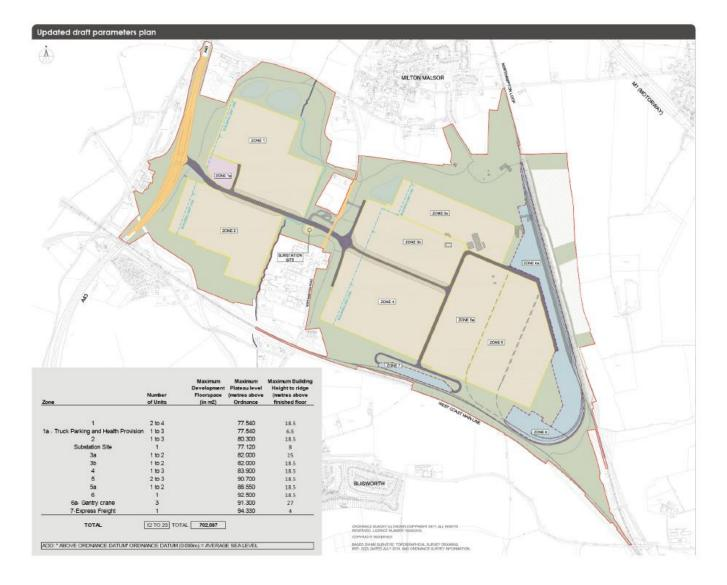


Parameters Plan

Updated draft parameters plan

This explains what we are currently seeking consent for. The final layout of the warehouses will be determined by market demand but will remain within the limits of this parameters plan.








Green Infrastructure Plan

Updated draft green infrastructure plan

This sets out the mitigation, which is considered to be embedded within the Development Proposals. These include the landscaping strategy and minimum bund heights and maximum plateau heights.








Illustrative Masterplan

Updated draft illustrative masterplan

This demonstrates one possible way of bringing forward the Development Proposals in accordance with the proposed parameters.



MILTON MALSOR





Rail update

- Development of proposals to ensure compliance with NPS:
 - At least 4 trains per day, 775m capability, direct main line access
- Further work undertaken with NR on the "GRIP" process
 - Technical work now complete to stage 2 (feasibility), confirming the ability of the proposals to operate as a SRFI
 - Statement of Common Ground being drafted to accompany the DCO application, along with a report on the technical work
 - Proposal received from NR to continue work beyond GRIP2:
 - Develop the preferred option for the first phase of rail works
 - Identify the earliest window to carry out works on the main line alongside other pre-programmed maintenance work





Access & Highways

- Refinement of highways designs
- These design changes informed by additional use of new Northamptonshire County highways model
- This further highway modelling and assessment has resulted in a reduction in the overall scope and extent of highway mitigation
- Detailed design work for highway mitigation ongoing (topo surveys completed, etc)
- Detailed design for A43 resulting in minor amendments and improvements
- Some minor changes to red-edge extents for some junctions (as per 2a Localised Consultation document)
- Ongoing dialogue with Highways England and NCC



Junction Mitigation at Phase 2

Approximate Site Boundary

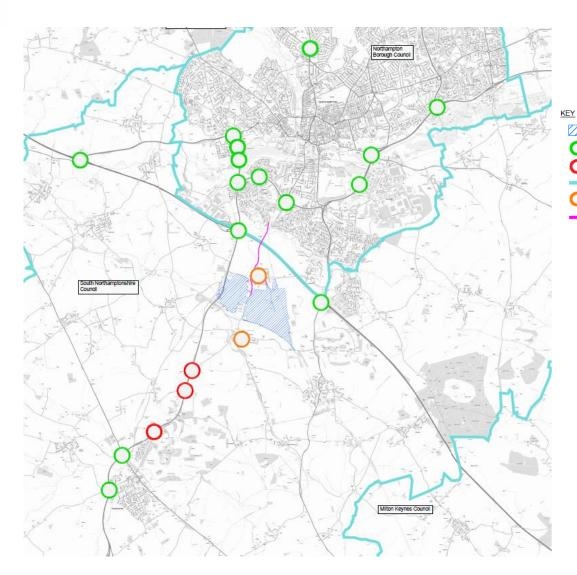
Mitigated Junction - Capacity Schemes

Mitigated Junction - Safety Schemes

Approximate District Boundaries

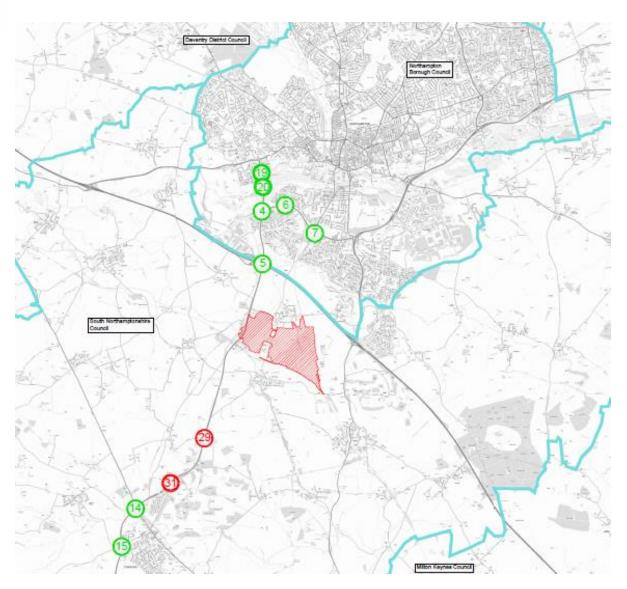
Potential Environmental Enhancement Scheme

Proposed Pedestrian/Cycle Improvements





Refined Junction Mitigation







Path to submission

- Complete Phase 2a Localised Consultation and consider feedback
- Finalise design review and refinement work
- Issue newsletter update the community and connect back following the Phase 2 Consultation
- Develop the suite of DCO application documents
- Submit the application to PINS
- Continue to keep the LLG informed



